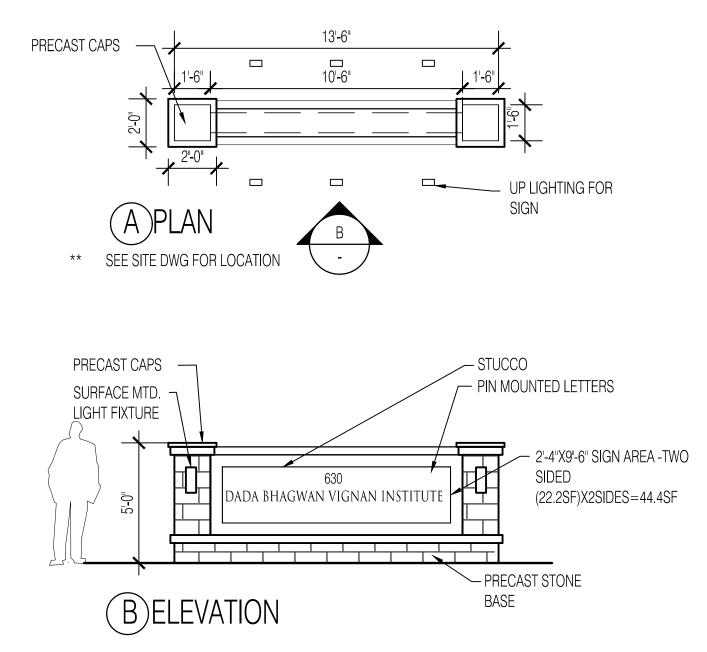
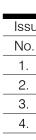


	SF CHART FIRST FLOOR 21,083 SF PASEMENT 2522 SE	Project Proposed House of Worship DBVI
	BASEMENT 2533 SF	Project Location 630 S. Middlebush Rd Lot # 46.03 Block #37.02 Township of Franklin, NJ Architect MISTRYDESIGN 17 Main Street, Suite 100 Netcong, NJ 07857 Tel: 973.347.2727 Fax: 973.347.2261 NJ Cert. of Authorization No: 21AC00079600
		zoning/planning board of Township of Franklin, Somerset County, New Jersey, held on, 2019. Chairman
DEPRESSED SPRINKLER PUMP PIT	91'-11 1/2"	Engineer

PARTIAL BASEMENT SCALE: 1/8" = 1'-0"

SIGN REQUIREMENT FREESTANDING SIGN CHURCH				
	MAX. #	MAX. SIGN AREA (SF)	MAX. SIGN HT (FT)	
REQUIRED	1	25 SF	5'	
PROPOSED	2 (2 SIDES)	22.2 SF X 2SIDES=44.4SF	5'	





Issues and Revisions ByCheckHHYMHHYMHHYMHHYM No. Date Issues and Revisions 1. 10.30.18 FOR DESIGN REVIEW 2. 11.26.18 FOR DESIGN REVIEW 3. 09.16.19 FOR CLIENT REVIEW 4. 09.27.19 FOR PLANNING BD REVIEW _____ _____ _____ NJ License No: 21AI01456400

_____ ------Registration and Signature Yogesh Mistry Gum

Scale



FREESTANDING SIGN PLAN & ELEVATION SCALE: 1/4" = 1'-0"

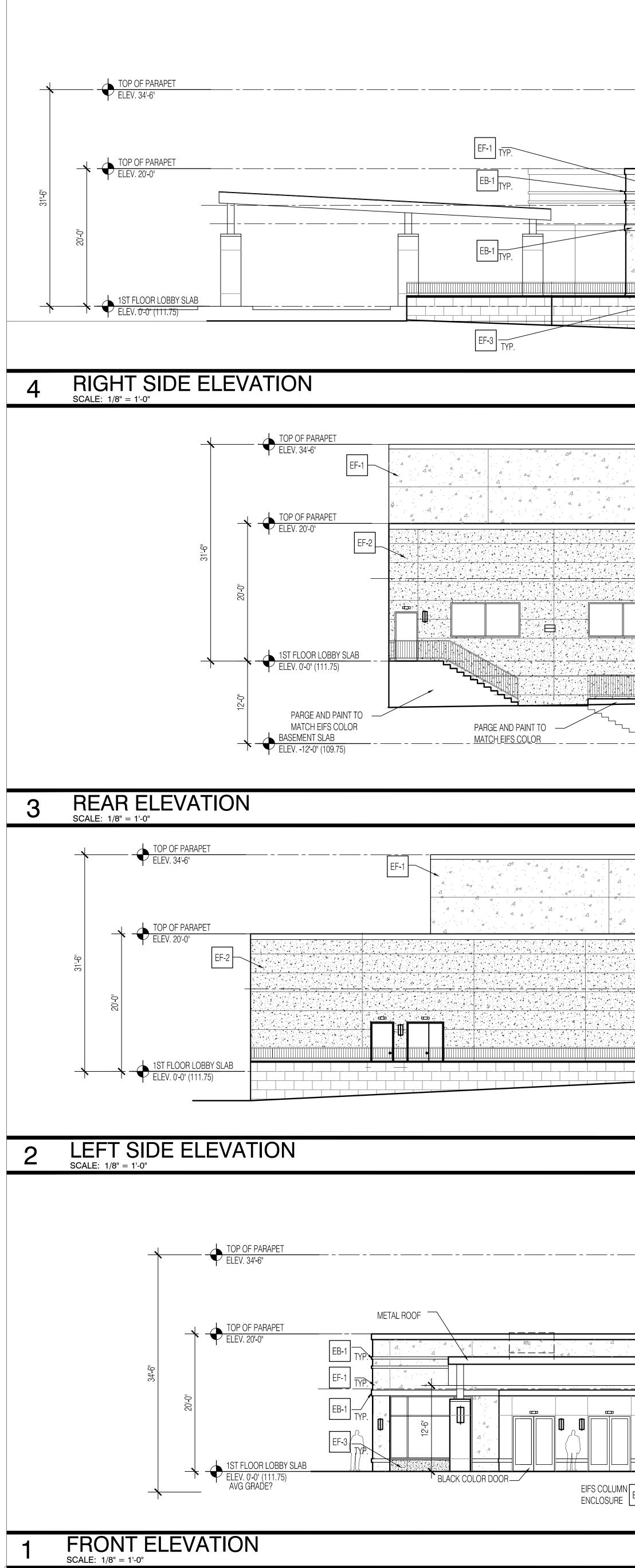
3

DRAWING LIST: A2.01 PROPOSED FIRST FLOOR PROPOSED PARTIAL BASEMENT PROPOSED LAWN SIGN A4.01 PROPOSED EXTERIOR ELEVATIONS

Drawing Description: PROPOSED FIRST FLOOR PLAN PROPOSED PARTIAL BASEMENT PROPOSED LAWN SIGN

Project Number: 1259-3 Computer File: A2.01

A2.01 Ref.North All drawings and written material appearing herein constitute original and unpublished work of the architect and may not be duplicated, used or disclosed without written consent of the architect. ©2019 MistryDesign LLC. All Rights Reserved



0
Project Project Proposed House of Worship DBVI Project Location 630 S. Middlebush Rd Lot # 46.03 Block #37.02 Township of Franklin, NJ Architect NISTRYDESIGN 17 Main Street, Suite 100 Netcong, NJ 07857 Tet: 973.347.2261 NJ Cert. of Authorization No: 21AC00079600 This plan was approved at a meeting of the zoning/planning board of Township of Franklin, Somerset County, New Jersey, held on, 2019.
Chairman Secretary Engineer
DRAWING LIST: A2.01 PROPOSED FIRST FLOOR PROPOSED PARTIAL BASEMENT PROPOSED LAWN SIGN A4.01 PROPOSED EXTERIOR ELEVATIONS X4.01 PROPOSED EXTERIOR ELEVATIONS X6.01 PROPOSED EXTERIOR ELEVATIONS X6.01 PROPOSED EXTERIOR ELEVATIONS X6.01 PROPOSED EXTERIOR ELEVATIONS X7.01 PROPOSED EXTERIOR ELEVATIONS
Image: Second state of the second s

FINISH LEGEND EF-1 EIFS-COLOR: TBD EF-2 EIFS-BELOW WINDOW SILL EF-3 EIFS-BELOW WINDOW SILL B-1 EIFS BAND- COLOR: TBD	Project Project Project Project DBVI Project Location 630 S. Middlebush Rd Lot # 46.03 Block #37.02 Township of Franklin, NJ Architect NISTRYDESIGN 17 Main Street, Suite 100 Netcong, NJ 07857 Tel: 973.347.2261 NJ Cert. of Authorization No: 21AC00079600 This plan was approved at a meeting of the zoning/planning board of Township of Franklin, Somerset County, New Jersey, held on, 2019.
	Chairman Secretary Engineer
	DRAWING LIST: A2.01 PROPOSED FIRST FLOOR PROPOSED PARTIAL BASEMENT PROPOSED LAWN SIGN A4.01 PROPOSED EXTERIOR ELEVATIONS Issues and Revisions By No. Date Issues and Revisions By Check 1 1. 10.30.18 FOR DESIGN REVIEW H YM 2. 11.26.18 FOR DESIGN REVIEW H YM 3. 09.16.19 FOR CLIENT REVIEW H YM 4. 09.27.19 FOR PLANNING BD REVIEW
	Image: stration and Signature Yogesh Mistry NJ License No: 21AI01456400 Mmm Drawing Description: PROPOSED EXTERIOR ELEVATIONS Project Number: 1259-3 Computer File: A4.01 Scale Image: strate st

Li - O LOR:	OR: TBD OR: TBD OR: TBD OW WINDOW SILL OW WINDOW SILL
	DRAWING LIST: A2.01 PROPOSED FIRST FLOOR PROPOSED PARTIAL BASEMENT PROPOSED LAWN SIGN A4.01 PROPOSED EXTERIOR ELEVATIONS A4.01 PROPOSED EXTERIOR ELEVATIONS No. Date Issues and Revisions By Check 1 10.30.18 FOR DESIGN REVIEW H YM 2. 11.26.18 FOR DESIGN REVIEW H YM 3. 09.16.19 FOR CLIENT REVIEW H YM 4. 09.27.19 FOR PLANNING BD REVIEW
	Image: Scale of the second state of